OTIS



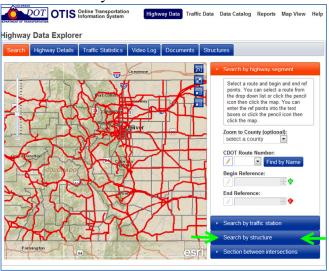


APPLICATION UPGRADES OCTOBER 8, 2013

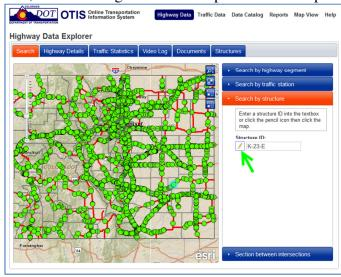
The OTIS application has been upgraded and enhanced with some new features. **You may need to clear your web browser's cookies & temporary files to see all the changes.

Enhancement #1: Search by Structure

• In Highway Data Explorer, a new "Search by structure" tab is now available.



- This tool works in two ways:
 - 1. Enter a valid **on-system major** structure ID in the Structure ID text box. Examples of valid IDs include: D-09-AE, K-18-CK
 - 2. Or, click the pencil icon, then click a green structure point on the map.



• Once a structure is selected, the various top tabs (Highway Details, Video Log, Structures, etc.) will reference that structure's location on the highway.

Enhancement #2: Description of Highway Segments in Highway Data Explorer

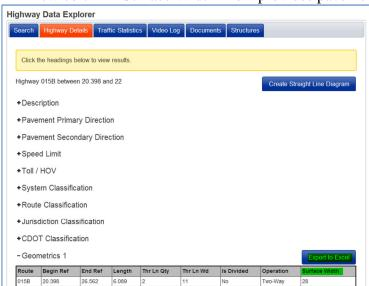
- In Highway Data Explorer,
 - o Highway Details tab.
 - A new "Description" table can now be opened



• When the table is opened, the Description column describes what is encountered at the beginning of that particular highway segment.

Enhancement #3: Surface Width Calculation

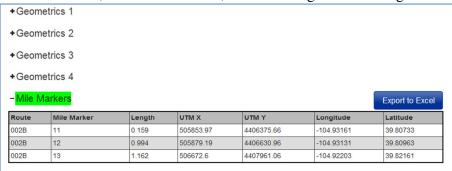
- In Highway Data Explorer,
 - o Highway Details tab,
 - Geometrics 1 table.
 - A new column "Surface Width" now provides pavement width data in feet



• The Export to Excel button for the Geometrics 1 table provides even more detailed information used for surface width and square yardage calculations.

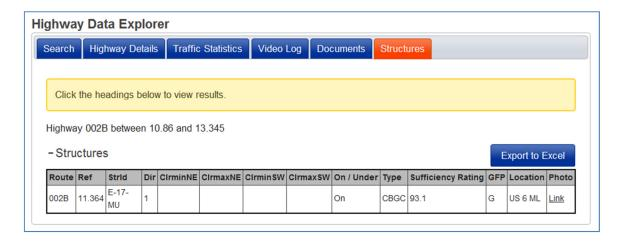
Enhancement #4: Mile Markers location information

- In Highway Data Explorer
 - o Highway Details tab
 - Mile Markers table.
 - Columns are provided for mile marker number, length (distance) to next mile marker, UTM coordinates, and Lat/Long Decimal Degree coordinates.



Enhancement #5: Structures table

- In Highway Data Explorer
 - o Structures tab, Structures table
 - The columns have been modified to provide On/Under, Structure Type, Sufficiency Rating, and GFP (Good-Fair-Poor) information



OTIS Support

If you are experiencing problems or have questions about OTIS MapView please contact Help Desk at 303-757-9317 (ext. 7-9317).